

Nayland-with-Wissington Access to Parks, Recreation **Grounds and Amenity**

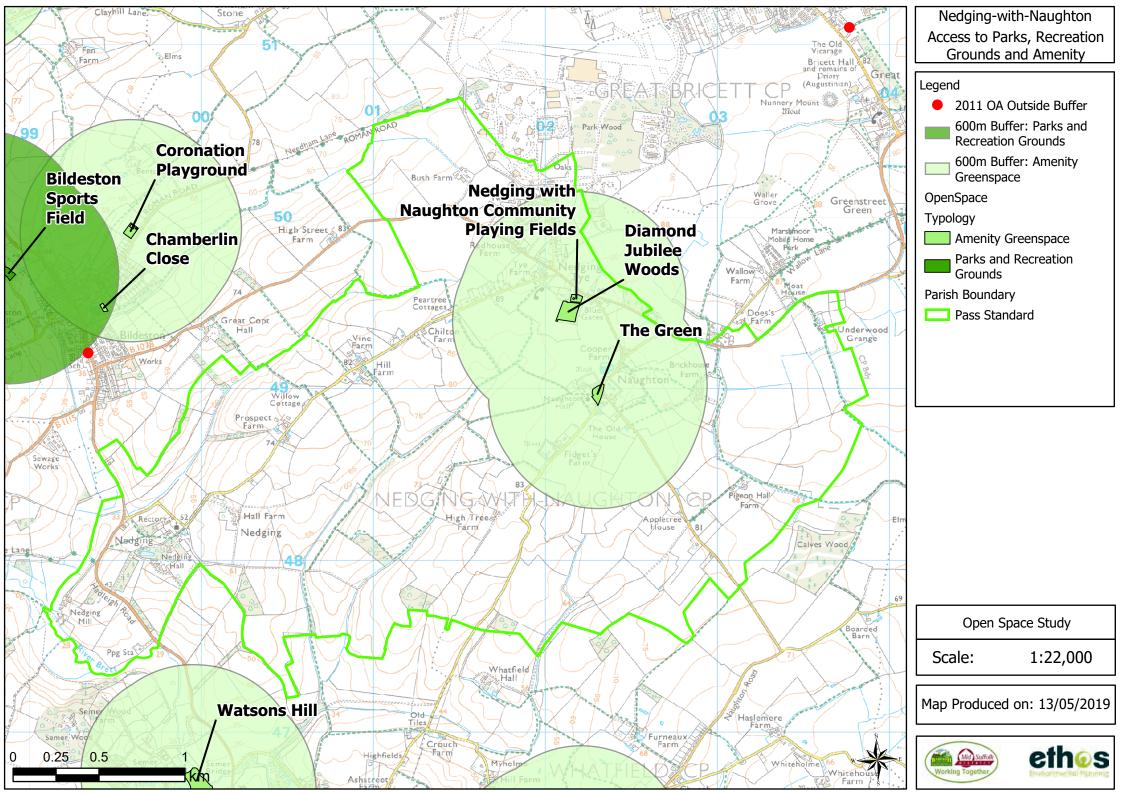
Open Space Study

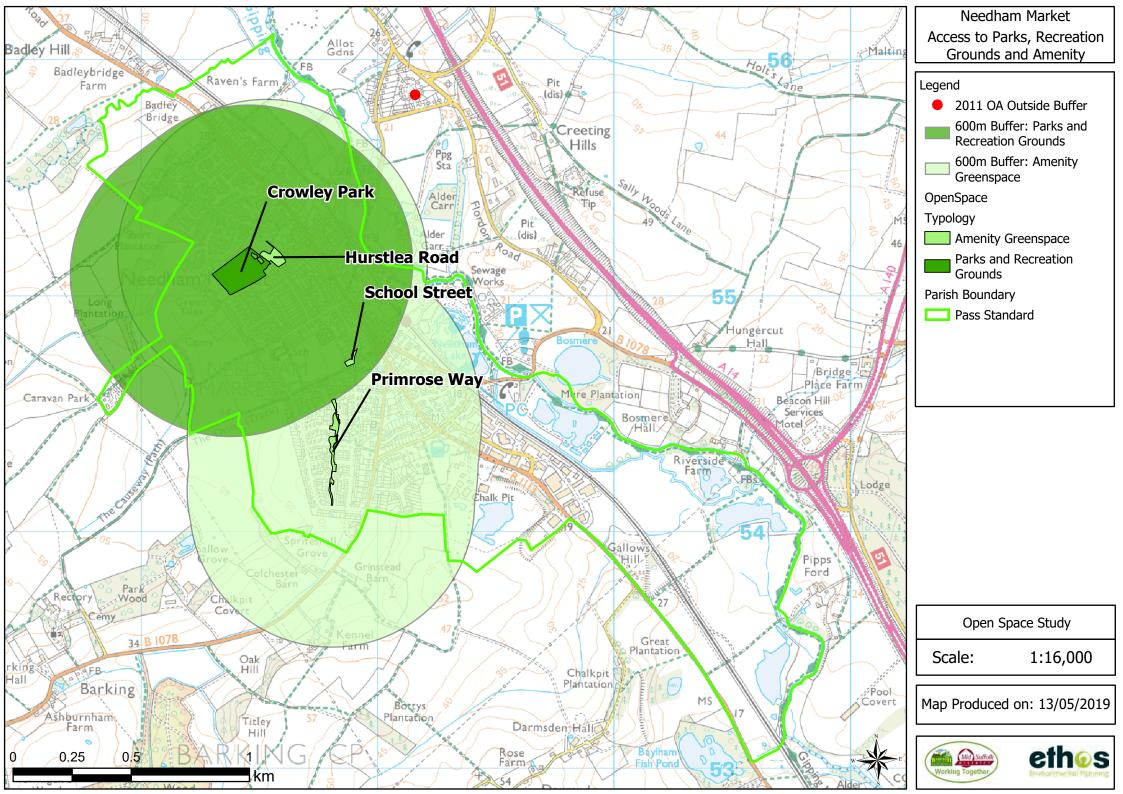
1:26,000

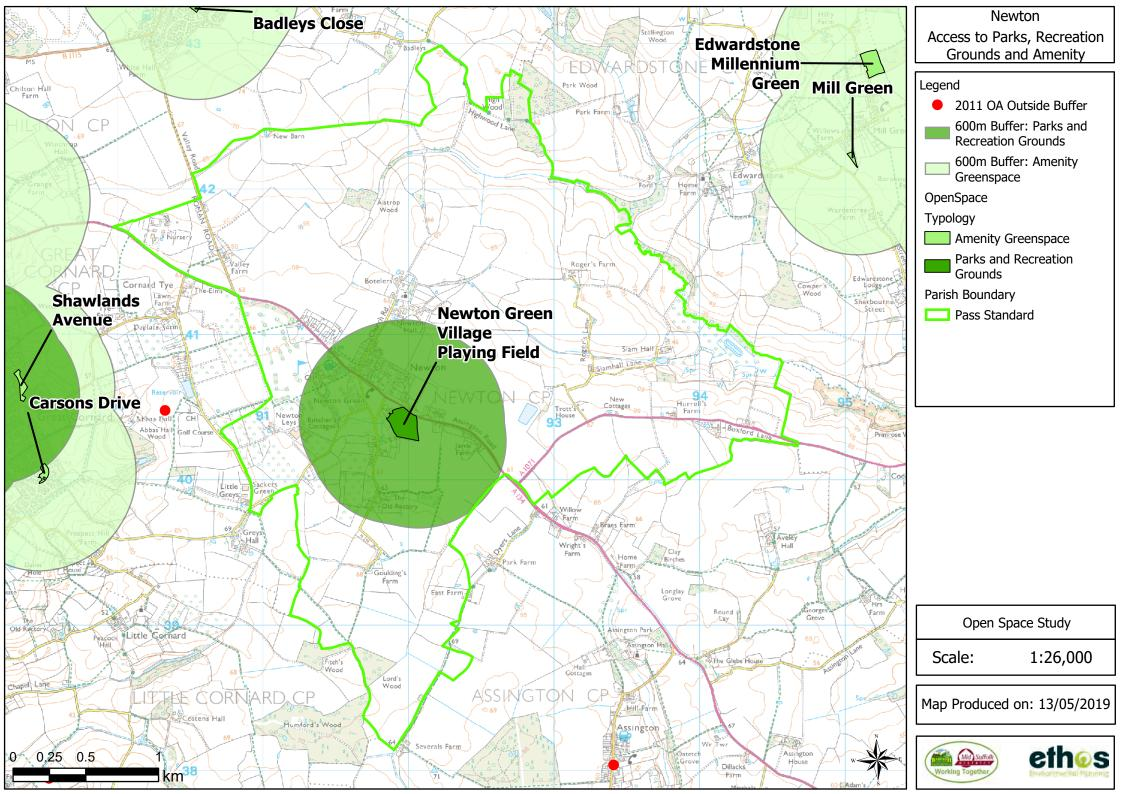
Map Produced on: 13/05/2019

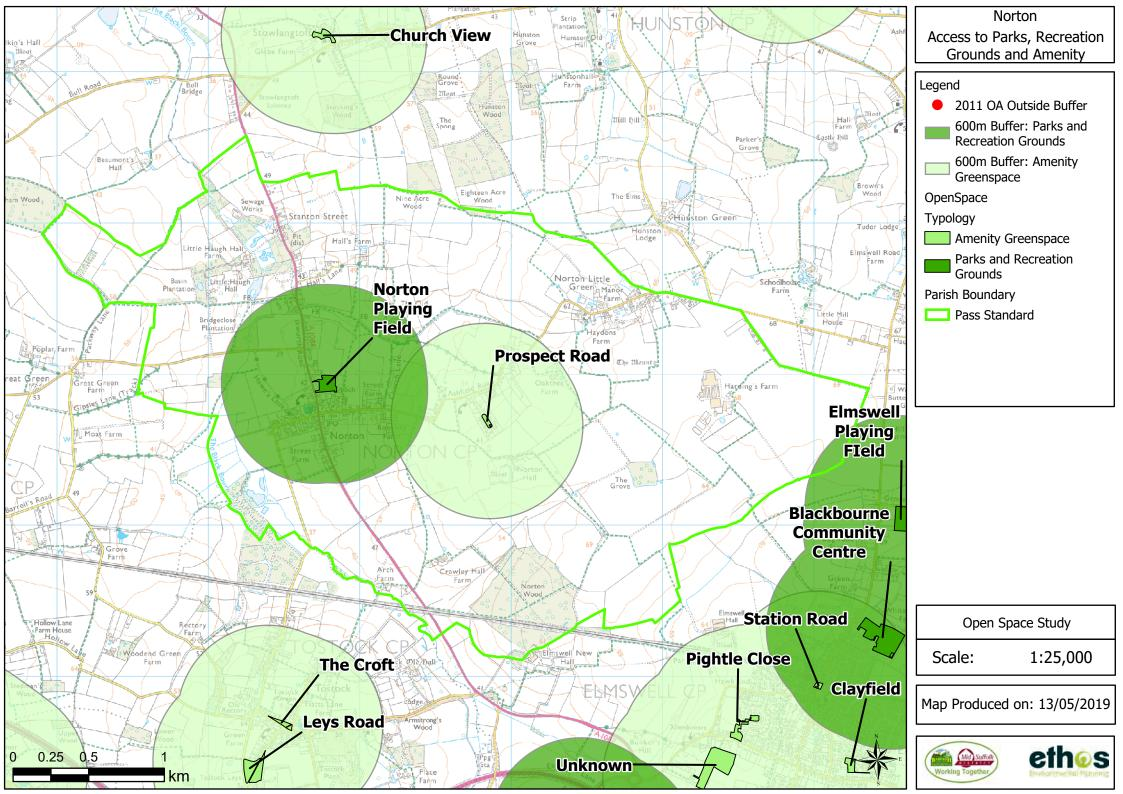


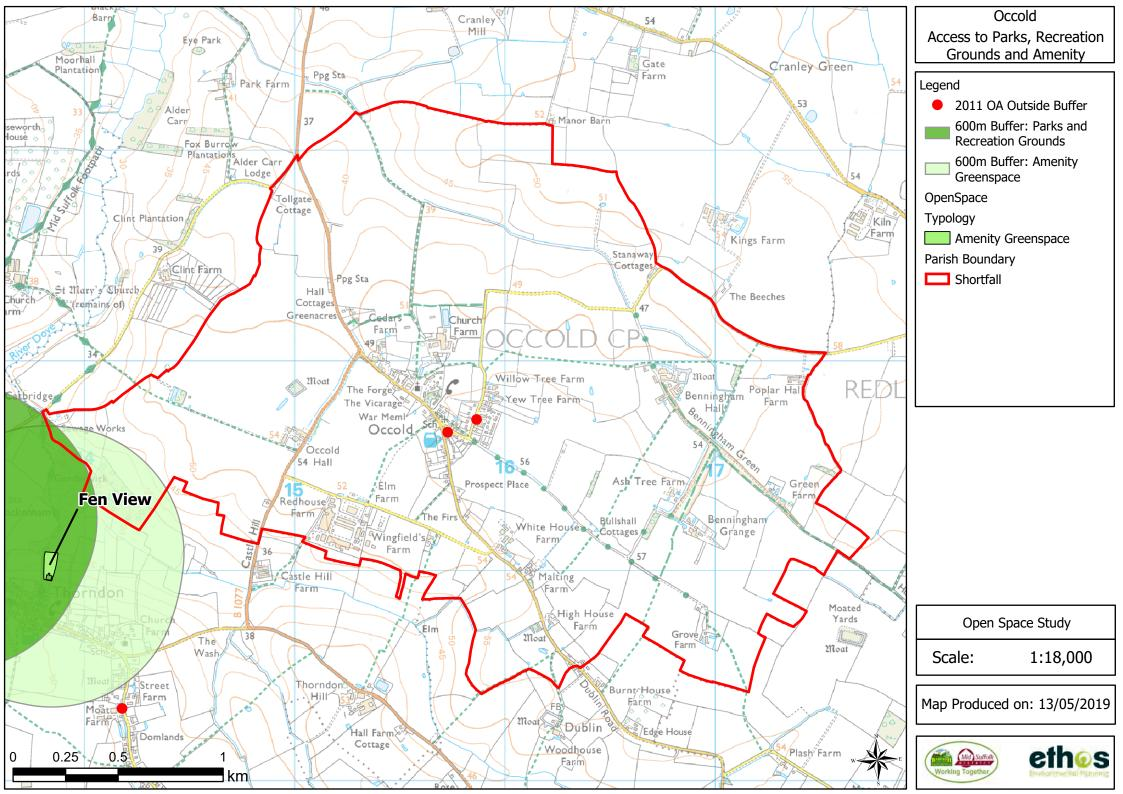


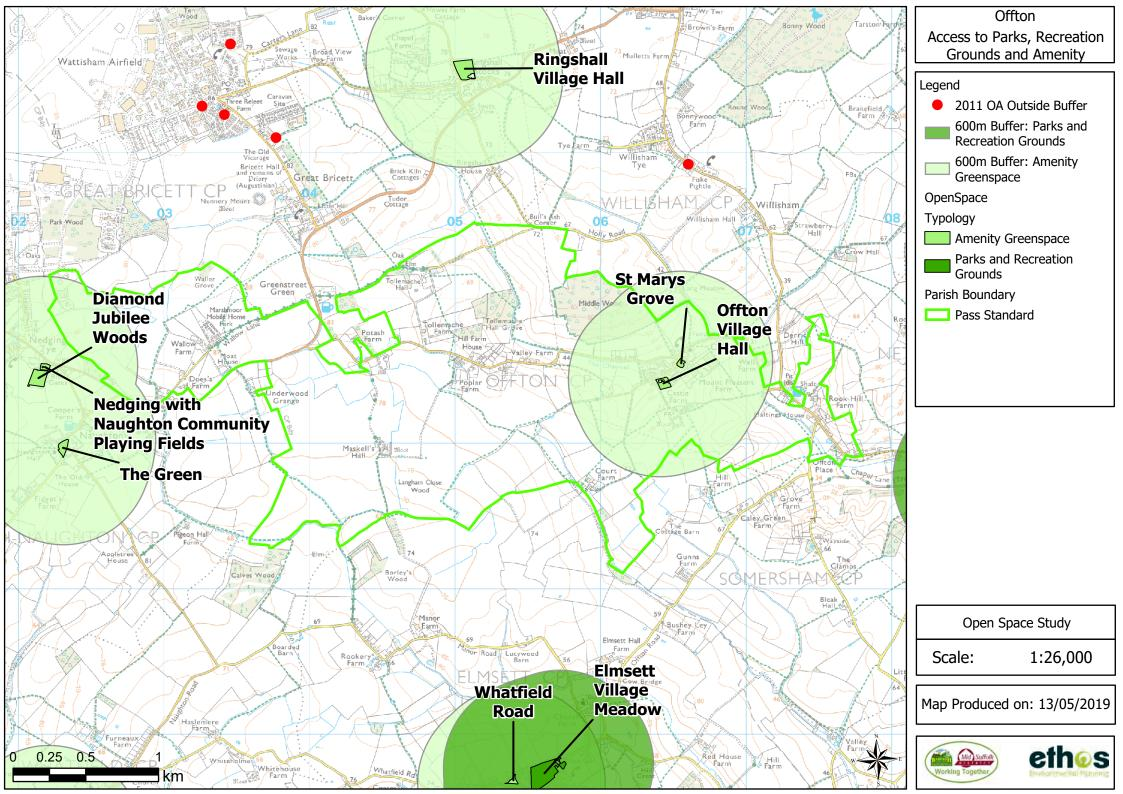


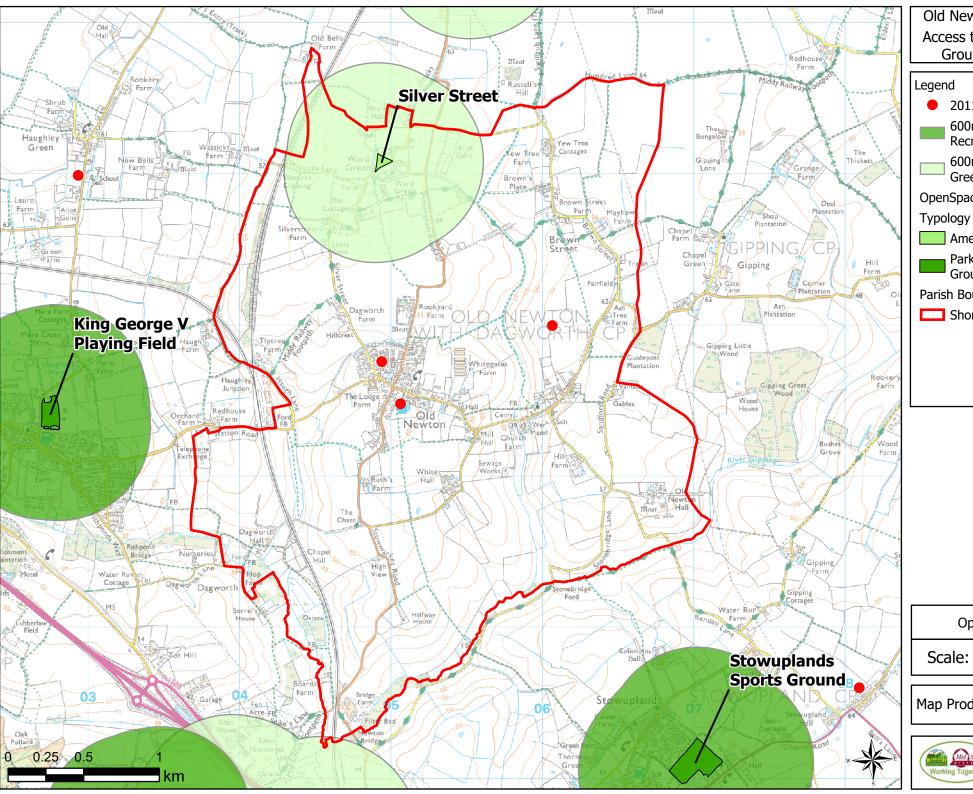












Old Newton with Dagworth Access to Parks, Recreation **Grounds and Amenity**

 2011 OA Outside Buffer 600m Buffer: Parks and **Recreation Grounds** 600m Buffer: Amenity Greenspace OpenSpace Amenity Greenspace Parks and Recreation Grounds Parish Boundary Shortfall

Open Space Study

1:25,000

Map Produced on: 13/05/2019





